
Progress of the Geological Investigation Plan in Asian Mountain Site



M. Miyahara High Energy Accelerator Research Organization (KEK)

M.Miyahara(Site Inspection)

Contents

1. Outline of the Two Domestic Candidate Sites in Japan

2. Some Issues of the Geological Investigation Plan in the Mountain Site

3. Progress of the Current Geological Survey Plan by the Japanese Government Budget

4. Future Plan

5. Summary

M. Miyahara Department of Advanced Accelerator Technologies/KEK Linear Collider Project Office

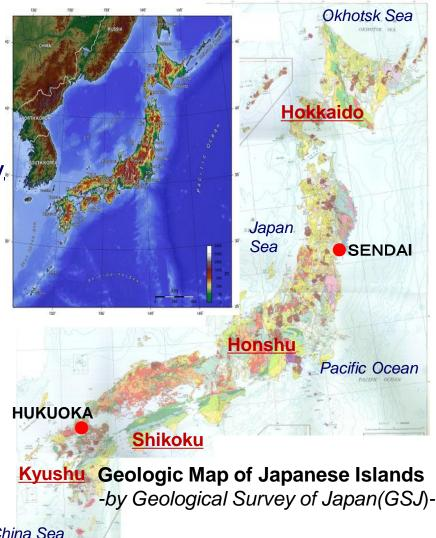
M.Miyahara(Site Inspection)

Global Design Effort - CFS

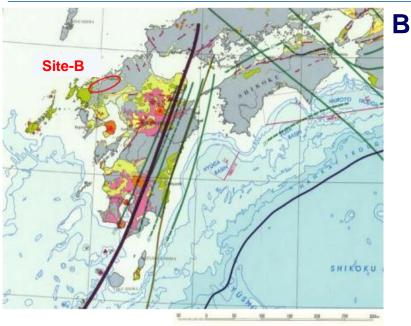
Background on the Japanese Land

Mountain Country

- 75% of the Japan Land is Covered in a Mountainous region
- Plains is only 10% of whole country
- <u>the Alluvial Plains;</u>
 The ground consists of the Soft
 Earth and Sand , and is considered generally to be Vulnerable to an Earthquake.
- <u>the Mountainous Area;</u>
 The ground consists of Hard Rock, and is considered generally to be Resistant to an Earthquake.

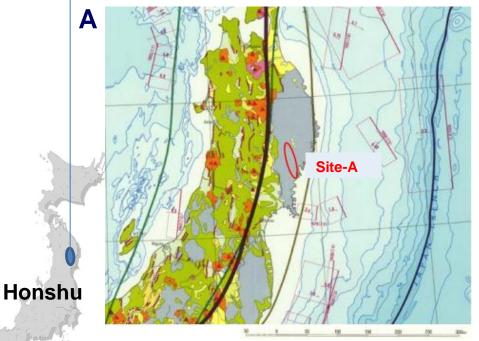


1. Outline about Two Candidate Sites in Japan **SEFURI-Site KITAKAMI-Site**



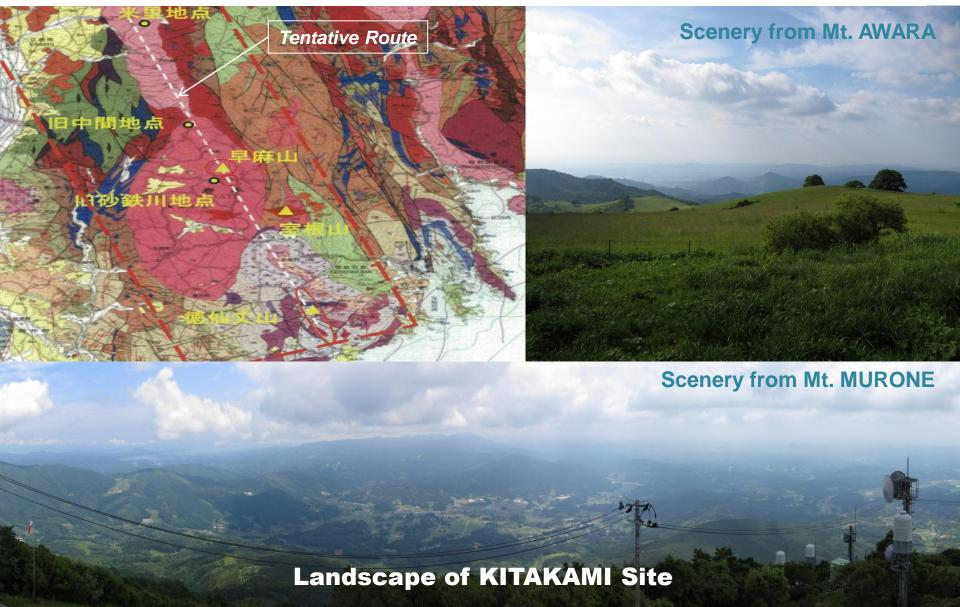
- Belong to FUKUOKA & SAGA Prefecture in KYUSHU District
- Located in stable Granite zone
- Have not Active Fault zone
- Separate from Volcano Front line
- Annual average Temperature:12°C
- Annual total Precipitation : 2,400mm

kyushu



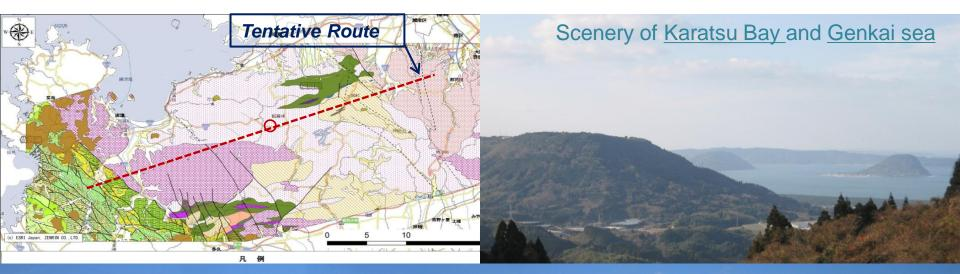
- Belong to IWATE & MIYAGI Prefecture in TOHOKU District
- Located in stable Granite zone
- Have not Active Fault zone
- Separate from Volcano Front line
- Annual average Temperature:10°C
- Annual total Precipitation : 1,300mm

KITAKAMI Site



M.Miyahara(Site Inspection)

SEFURI Site



Whole View of of WAKIYAMA District

Landscape of SEFURI Site

M.Miyahara(Site Inspection)

Similar points in Both Candidate Sites - KITAKAMI Site & SEFURI Site -

Topography & Geological Feature

- Both sites are located in the <u>natural woodland</u> region.
- Located in the <u>representative Granite zone</u> in Japan.
- Estimated that there is not an Active fault in the Planning zone.
- There is not a Volcano in the neighborhood.

Infrastructure & Social Condition

- There are a lot of villages in the neighborhood, and the access road is in a comparatively good state.
- <u>High Voltage Transmission Line</u> passes near the Site.
- The local government is active the invitation of the ILC project.
- Local community is cooperative to the project.

2. Some Issues of the Geological Survey in Mountain Site

What should we understand for Geological survey?

- Originally, the Geological Feature Prediction in the Large Depth Underground is very difficult.
- But we must predict the Geological Feature of the Site to Design and build the ILC Facilities.

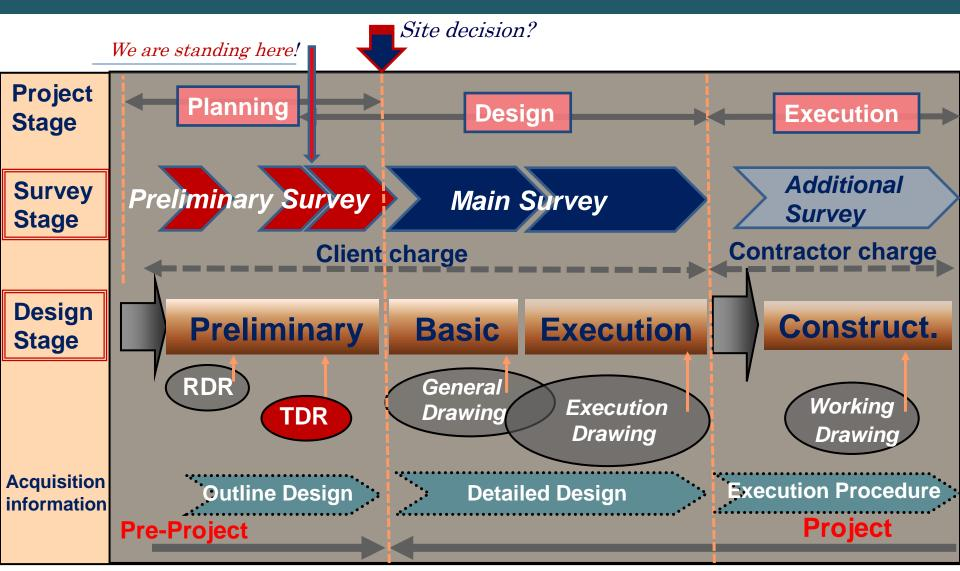
What should we do for the Geological Prediction in Mountain Site ?

- We must make the better Investigation plan.
- We must choose the most suitable Investigation Technology.
- We need the best Investigation <u>Analysis and Evaluation</u>.



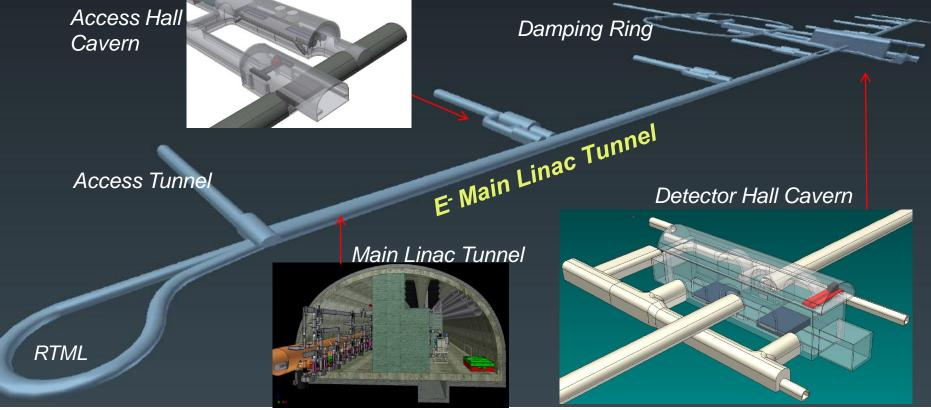
Perspective of the Geological Survey for ILC in Japanese Mountain Site

9



Various structures group under the ground in Asian Mountainous Site

 Beam Tunnel; ML-Tunnel, BDS Tunnel, Damping Ring Tunnel, RTML
 Other tunnel; Service Tunnel, Access Tunnel, Refuge Tunnel, etc.
 Cavern; Detector Hall Cavern, Access Hall cavern, and Various kind of Cavern for Cryogenics Plant, Machine & Electric, etc.



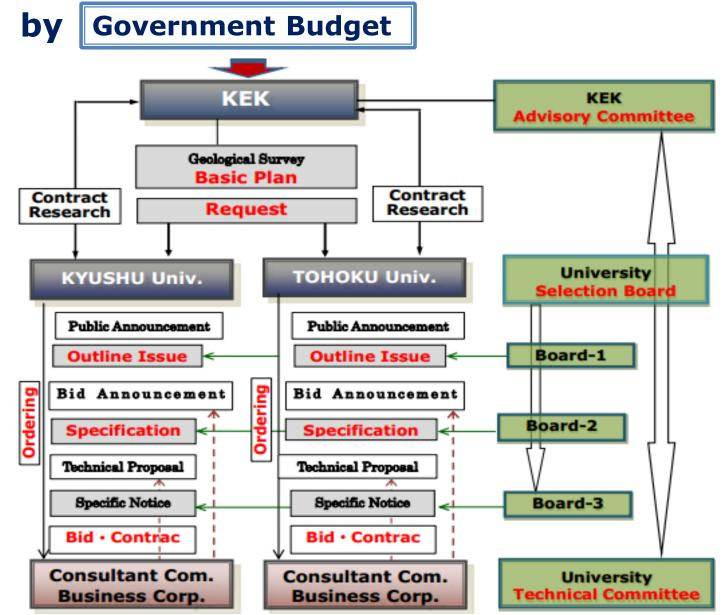
3. Progress of the Current Investigation Plan by the <u>Government Budget</u>

Basic Policy in this Investigation Plan

1. Confirmation of the Geological Feature Constitution

- Distribution of the Stable bedrock zone to 50 km Length
- Natural Ground Condition, Weathering Layer, Intrusive Rocks, Border of the Different Rock zone, etc.
- 2. Confirmation of the Bedrock Property
 - Grasp of the Bedrock Property & Bedrock Strength without the hindrance for the Construction of the Tunnel & Cavern
- 3. Confirmation of the Dislocation Zone
 - Extraction of the Fault Line by the Lineament Survey
 - It is a necessary condition that there is not an Active Fault

Flow of the Geological Investigation



Geological Survey Plan in Progress



Main Survey Items
The Survey of the surface topography & geological feature
Boring Investigation
Physical Exploration

Boring

Physical Exploration

Boring

LCWS, Arlington, UTA, Oct 22-26, 2012

Drawing by : M.Arai/shinano seizu

Main Geological Survey Contents

Lineament Survey

Survey Item	Survey Contents
Lineament Survey (Aerial photo mapping)	 Reading of the geological feature information based on topography information by the aerial photograph Confirmation of the dislocation The extraction of the lineament

Example: Lineament Mapping

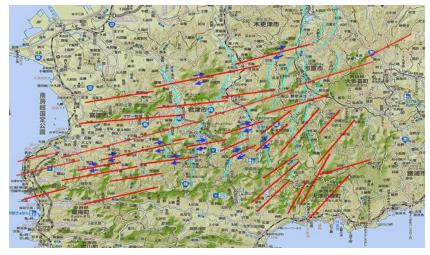
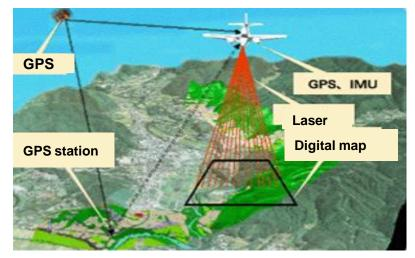


Image: Aviation laser survey

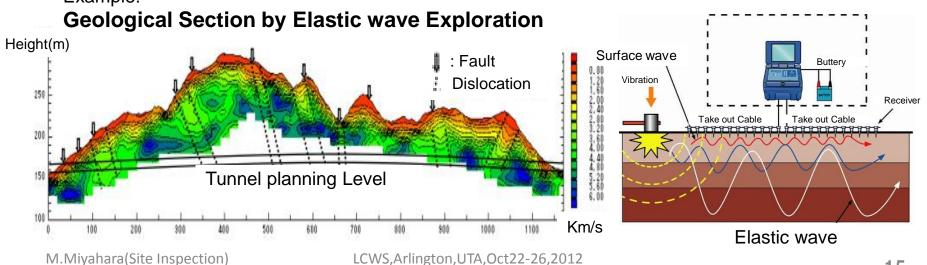


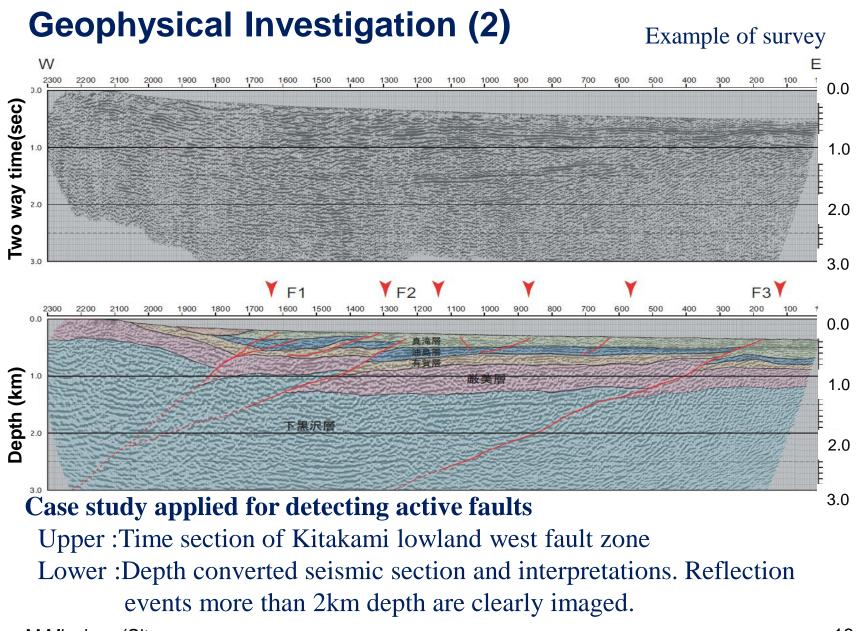
M.Miyahara(Site Inspection)

Geophysical Investigation (1)

Survey Item	Survey Contents
Geophysical Exploration	Grasp of bedrock depth and the bedrock constitution by the elastic wave speed of the natural ground - elastic wave exploration - electric exploration - electromagnetic wave exploration

Example:





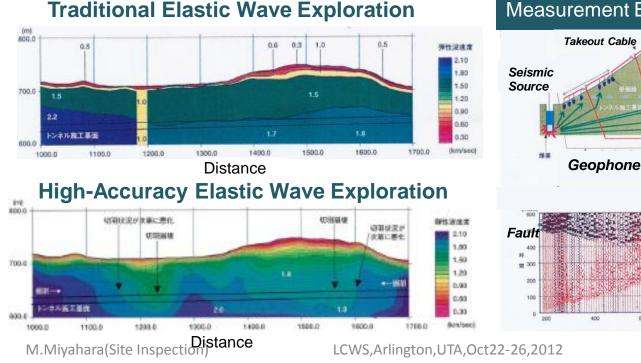
M.Miyahara(Site Inspection)

Geophysical Investigation (3)

High-Accuracy Refraction Seismic Survey

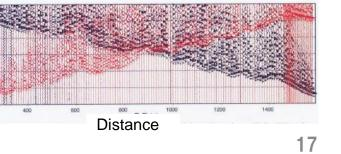
We can get the data of the high quality by the measurement with digital and multi channel measuring instrument.

As a result, we got possible to know highly precise elastic wave speed by the complicated topography which seems to be mountains area.





Fault



Fault

DAS-1システム

Main Contents of the Geological Survey Plan in KITAKAMI Site / TOHOKU Univ.

Basic policy

- Lineament extraction based on a correct topographical map
- Confirmation of the geological feature condition by geophysical survey and the boring survey

Main item of the field survey

- Aviation Laser Survey : Making the Correct Topographical Map.
- Elastic wave speed exploration in central region.
- Boring Survey in the vicinity of the detector hall area.

Item	Quantity	Remarks
Aviation Laser Survey	100km ²	Making the correct topographical map
Geophysical Exploration	14 km	Elastic wave exploration
Bedrock Boring survey	1~2 point	Various examinations in field & by the core sample

Main Contents of the Geological Survey Plan in SEFURI Site / KYUSHU Univ.

Basic policy

- Geological analysis by the inflection of the existing documents.
- Lineament extraction by the existing aerial photo reading.
- Contribute to positioning of the Detector hall & Tunnel route by various geological feature information.

Main item of the field survey

- Surface survey for topographical map making.
- Geophysical exploration in the experiment hall area.
- Boring survey in the vicinity of the detector hall area.

Item	Quantity	Remarks
Surface Survey	200km ²	Making the correct topographical map
Geophysical Exploration	10 km	Electro magnetic wave survey
Bedrock Boring survey	1~2 point	Various survey in field & physical Test by the core sample
M Miyahara(Site Inspection)	Arlington LITA Oct22	-26 2012

4. Future Plan of Geological Survey

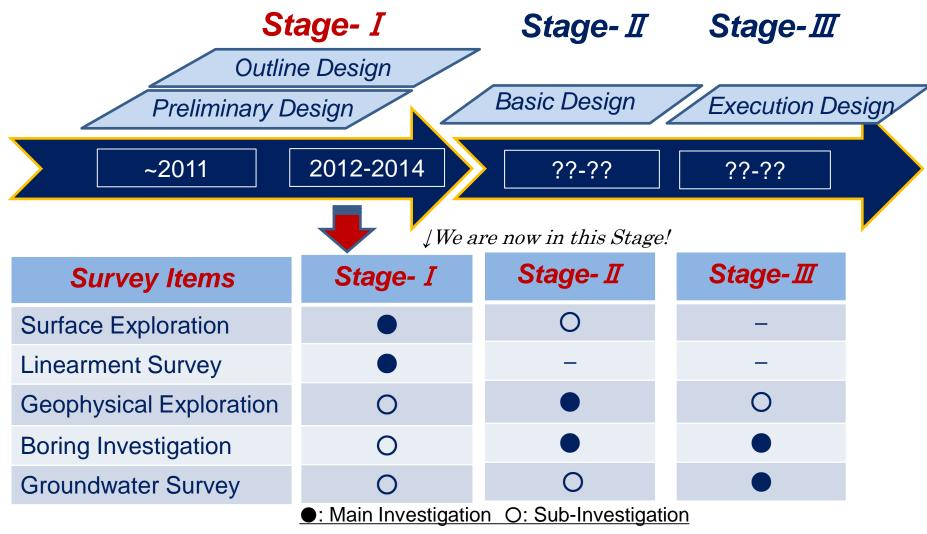
Purpose of the Geological Survey at the Next Stage

- Bedrock Property important for the detailed structure Design of the Tunnel and Cavern. For Example; Support Structure
- Collection of Information that is necessary for an Execution plan

Viewpoint in ILC

- Depths weathering of the Granite,
- Fractured Zone and Alteration Zone with the crush
- Correspondence to a Different Rock Kind
- Detailed Groundwater Information to need for the anti-Drainage Measure.
- Introduction of the <u>Pilot Tunnel for Investigation</u> in the Experiment hall Area.

Development of the Geological Survey for Asian Mountain Site



M.Miyahara(Site Inspection)

Summary

- We push forward the geological survey in two domestic candidate site now.
- We are going to summarize findings in the half in 2013.
- We must plan the secondary survey following this survey to conclude preliminary geological survey.
- Large-scale survey is necessary at the design stage.
- We should develop the result by this pilot investigation at the next stage
- We should do the investigation by the cooperation with the civil-engineer and designer at the next stage.